

North American Focused Gold Exploration Company

May 2024



EDG: TSX.V | ENGF: OTC Pink | Frankfurt: 3EG



Corporate Disclosure

The information contained herein, while obtained from sources which we believe are reliable, is not guaranteed as to its accuracy or completeness. The company is an exploration stage mineral resource exploration company and none of its mineral projects have yet to be proven to be economic. The contents of this presentation is for information purposes only and does not constitute an offer to sell or a solicitation to purchase any securities referred to herein.

Forward-looking Statements

This presentation contains "forward-looking information" within the meaning of applicable Canadian securities regulations. All statements other than statements of historical fact herein, including, without limitation, statements regarding the company's plans, goals or objectives and future exploration, development, potential mineralization, exploration results and future plans are forward-looking statements that involve various risks and uncertainties. There can be no assurance that such statements will prove to be accurate, and actual results and future events could differ materially from those anticipated in such statements. Readers are advised not to place an undue reliance on forward-looking statements.

EDG: TSX.V | ENGF: OTC Pink | Frankfurt: 3EG



Corporate Snapshot

Shares Outstanding (May 3, 2024)	151.9m
Market Capitalization (C\$0.15 – May 3, 2024)	C\$22.8 m
Options (C\$0.05 – C\$0.34)	7.4 m
Warrants (C\$0.42 – C\$0.55)	4.2 m
Fully Diluted (May 3, 2024)	163.5 m
Working Capital (Dec 30, 2023)	C\$2.29 m*
* inclu	des mankatable segurities

includes marketable securities

Key People

Robert T. Boyd President, CEO & Director

Darren O'Brien Vice President Exploration

Teresa Cheng CFO & Corporate Secretary Richard Gilliam Director

H. Ross Arnold Director

Robert Pease Director

J. Christopher Mitchell Director



Endurance Gold Corporation – Opportunities

Endurance Gold – An Opportunity Generator with Pre-Existing Projects Divested for Cash, Shares, &/or Royalty such as:

- Rattlesnake Hills Au, WY SOLD to GFG Resources (TSX-V;GFG)
- Pardo Paleoplacer Au, Ontario SOLD to Inventus Mining (TSX-V;IVS)

Current **100% controlled** Drill-Stage Projects in excellent jurisdictions are;

- Elephant Mtn Gold Project, Central Alaska Tombstone Gold Belt -Intrusive Hosted Gold - 0.40 gpt Au over 147 m – 6 Large Targets - needs +\$2 Million drilling FOR SALE or JOINT VENTURE
- Bandito Rare-Earth Niobium, Yukon Syenite Intrusive hosted HOLD
- Reliance Gold Project, Gold Bridge BC "Epizonal" Orogenic The Exploration and Funding Focus for the Company SELF FUNDED



Endurance Gold Corporation – Core Gold Assets

HIGHLIGHTS AND PLANS

100% controlled - Drill-ready Gold Projects - top-ranked jurisdictions.

Reliance Gold Project, B.C. – Epizonal Orogenic – 2023 Drilling

- Next to a former +4 m ounce producer
- Six phases of drilling up to 15.7 gpt Gold over 28.4 m
- 1.5 km +100 ppb gold-in-soil strong system strike potential
- 84 RC Holes completed with excellent results
- 82 DD Holes with excellent assay results

Elephant Mtn Project, Alaska – Intrusive Hosted Gold

- Within the Yukon-Alaska Tombstone Gold Belt
- Six drill targets (kilometre scale) within an emerging 12 x 5 km district.
- Drill intersections such as 0.40 gpt Gold over 147 m and 4.1 gpt Gold over 4.6 m
- Permitted Further drilling warranted

AVAILABLE FOR JOINT VENTURE OR STRATEGIC ALTERNATIVE



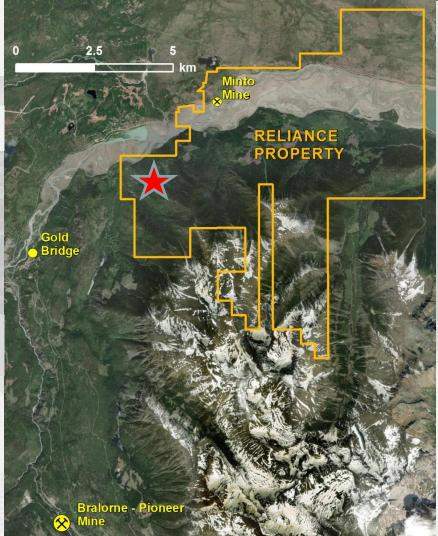
Reliance Gold Project Bralorne Camp, Gold Bridge, B.C.

New Surface Discovery 10 km from historic Bralorne Camp (+4 million ounces of historic production)



4 hour Drive from Vancouver







Reliance Gold Project, Gold Bridge, BC Program Activity Highlights 2020 to 2023

"Discovery Stage" Gold Project in a productive gold camp.

- Early Exploration between 1985 and 2008 limited focus over about 100 m Never systematically explored
- Progress since 2020 Systematically Expanded potential to 2 km.
- 2020 to 2022 Surface channel sampling Excellent Surface Results
- 2020, 2021 & 2022 Reverse Circulation ('RC') drilling 84 RC holes
- 2021 to 2023 82 Diamond Drill Holes at Eagle & Imperial Zones
- Excellent drilling Results statistics
- Highlights Eagle Expanded to 550 m strike Deep +30 m wide Imperial Zone
- 2024 Drilling to grow on Strike and at Depth



Reliance Gold Project, B.C. Best Diamond Drill Holes 2021 to 2023

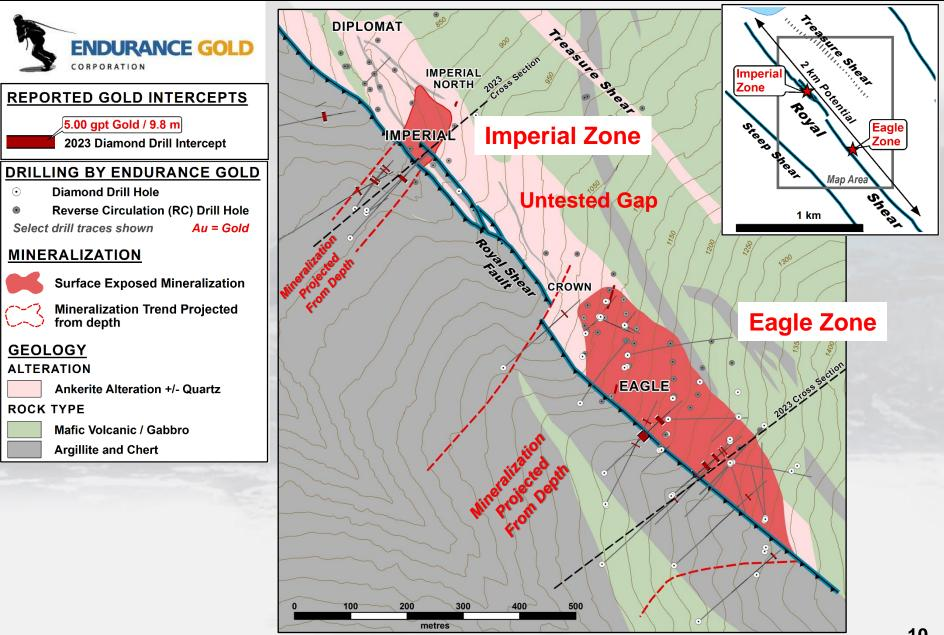
Zone & DDH	<u>From</u>	<u>g/t X m</u>	<u>Au g/t / Metre</u>
Eagle - 22-058	32.1	426	3.05 gpt / 139.9m
Eagle - 21-020	33.3	389	15.70 gpt / 24.8m
Imperial - 21-009	161.0	210	8.47 gpt / 24.9m
Eagle - 21-006	25.6	210	8.62 gpt / 24.4m
Eagle - 23-076	9.3	133	5.80 gpt / 23.0m
Eagle - 22-027	109.2	124	4.16 gpt / 30.0m
Eagle - 22-026	80.4	108	8.06 gpt / 13.5m
Eagle - 22-024	27.0	100	8.41 gpt / 12.0m
Eagle - 22-036	35.4	97	7.65 gpt / 12.7m
Eagle - 22-031	124.9	90	7.58 gpt / 11.9m
Eagle - 22-045	35.1	84	7.31 gpt / 11.6m
Eagle - 21-004	1.0	84	4.44 gpt / 19.0m
Imperial - 23-065	212.8	83	8.98 gpt / 9.3m
Eagle - 22-028	97.0	82	2.59 gpt / 31.6m
Imperial - 23-066	306.5	72	17.28 gpt / 4.2m



Reliance Gold Project Bralorne Camp, Gold Bridge B.C.




Reliance Gold Project Royal Shear Geology & Cross Sections





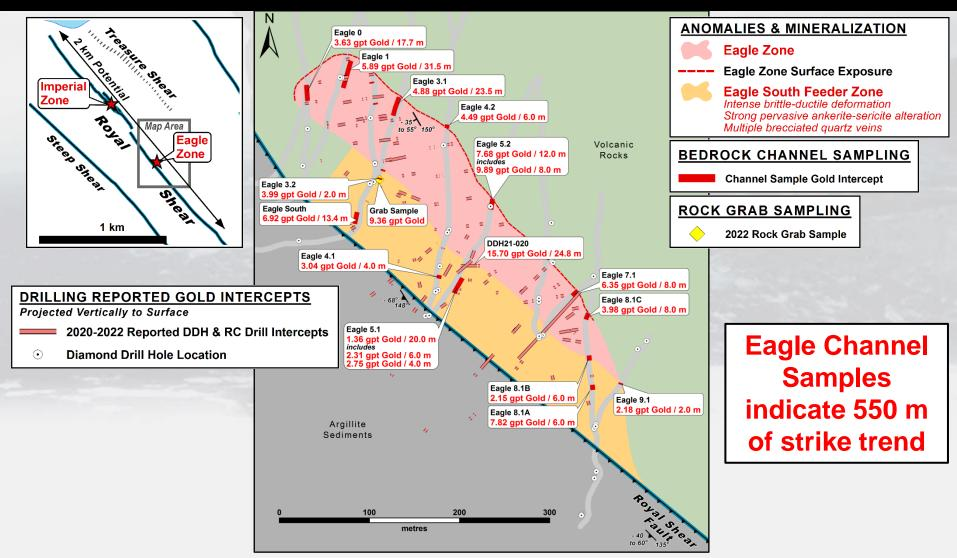
Reliance Gold Project Eagle Zone at Eagle 3 Road – West Dipping Shear Zone



with average 4.88 gpt Gold over 23.5 metres



Reliance Gold Project Bedrock Channel Samples Eagle Zone





Reliance Gold Project, BC – 2020, 2021 & 2022 RC Drilling

- Completed 84 RC Drill Holes in 2020, 2021 and spring 2022.
- Excellent results statistics in RC 40 of 84 RC holes returned > 10 gram*m
- Most of the Best RC holes in the EAGLE Area with some excellent results:
 - 14.08 gpt Gold over 15.24 m
 - 8.57 gpt Gold over 10.66 m
- IMPERIAL Zone Up plunge Intersection 7.23 gpt Gold over 4.6 m
- DIPLOMAT Zone 16.49 gpt Gold over 4.57 m

SENDURANCE GOLD

Reliance Gold Project, BC – 2021 to 2023 DDH Statistics

- 1. Completed 82 Diamond Drill Holes between 2021 to 2023
- 2. Majority of Drill holes at the **Eagle Area** SIGNIFICANT DISCOVERY
 - 15.7 gpt Gold over 24.8 m including 26.96 gpt Gold over 4.1 m
 - 8.62 gpt Gold over 24.4 m including 17.02 gpt Gold over 4.3 m
 - 8.41 gpt Gold over 12.0 m, 8.05 gpt Gold over 13.0 m.
 - 3.05 gpt Gold / 139.9 m, 4.16 gpt Gold / 30.0 m, 5.8 gpt Gold / 23 m
- 3. 11 Diamond Drill holes at the Imperial Zone majority mineralized
 - 8.47 gpt Gold over 24.9 m including 16.27 gpt Gold over 10.5 m
 - 8.98 gpt Gold over 9.3 m including 12.44 gpt Gold over 6.0 m
 - 17.28 gpt Gold over 4.2 m including 35.20 gpt Gold over 1.3 m
- 4. 53 of 82 DDH have significant intersections with a total of 88 significant intersections exceeding 10 gram X metre (in minimum 3 m mineralized width)
- 5. 15 of 82 DDH have excellent drill intersections (72 to 426 gram X metre)

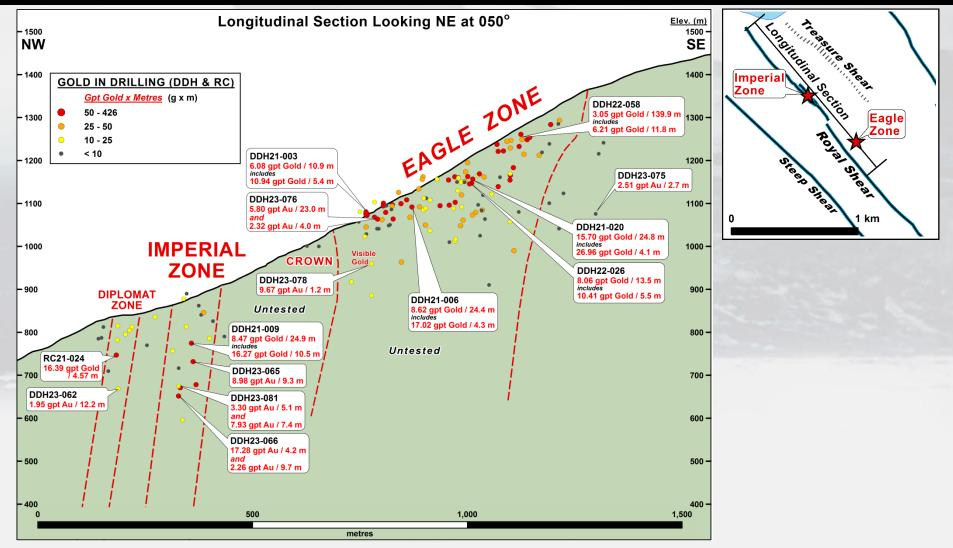


Reliance Gold Project, B.C. Best Diamond Drill Holes 2021 to 2023

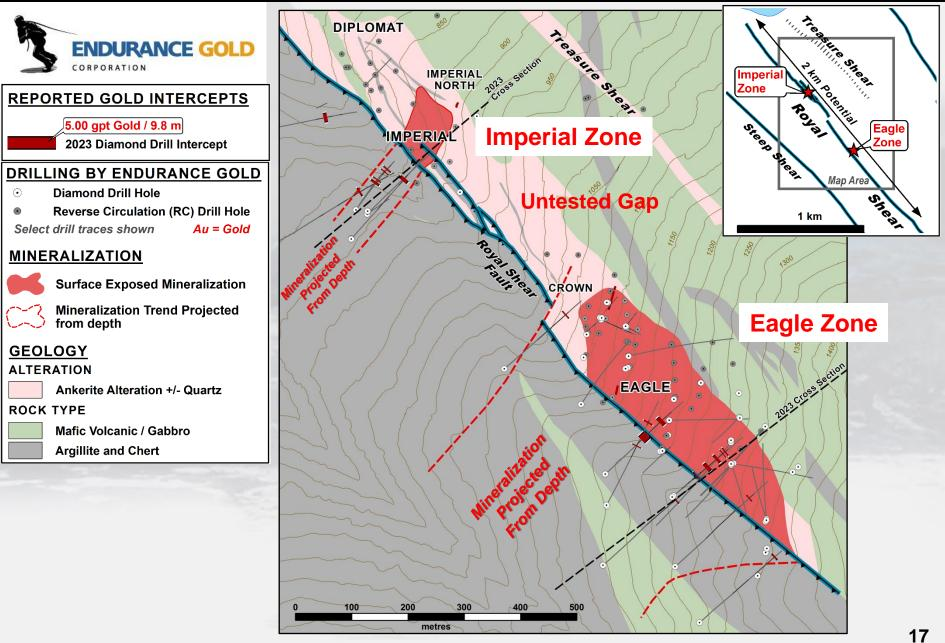
Zone & DDH	<u>From</u>	<u>g/t X m</u>	<u>Au g/t / Metre</u>
Eagle - 22-058	32.1	426	3.05 gpt / 139.9m
Eagle - 21-020	33.3	389	15.70 gpt / 24.8m
Imperial - 21-009	161.0	210	8.47 gpt / 24.9m
Eagle - 21-006	25.6	210	8.62 gpt / 24.4m
Eagle - 23-076	9.3	133	5.80 gpt / 23.0m
Eagle - 22-027	109.2	124	4.16 gpt / 30.0m
Eagle - 22-026	80.4	108	8.06 gpt / 13.5m
Eagle - 22-024	27.0	100	8.41 gpt / 12.0m
Eagle - 22-036	35.4	97	7.65 gpt / 12.7m
Eagle - 22-031	124.9	90	7.58 gpt / 11.9m
Eagle - 22-045	35.1	84	7.31 gpt / 11.6m
Eagle - 21-004	1.0	84	4.44 gpt / 19.0m
Imperial - 23-065	212.8	83	8.98 gpt / 9.3m
Eagle - 22-028	97.0	82	2.59 gpt / 31.6m
Imperial - 23-066	306.5	72	17.28 gpt / 4.2m

Reliance Gold Project Entire Longitudinal Section – Open to Expansion

ENDURANCE GOLD

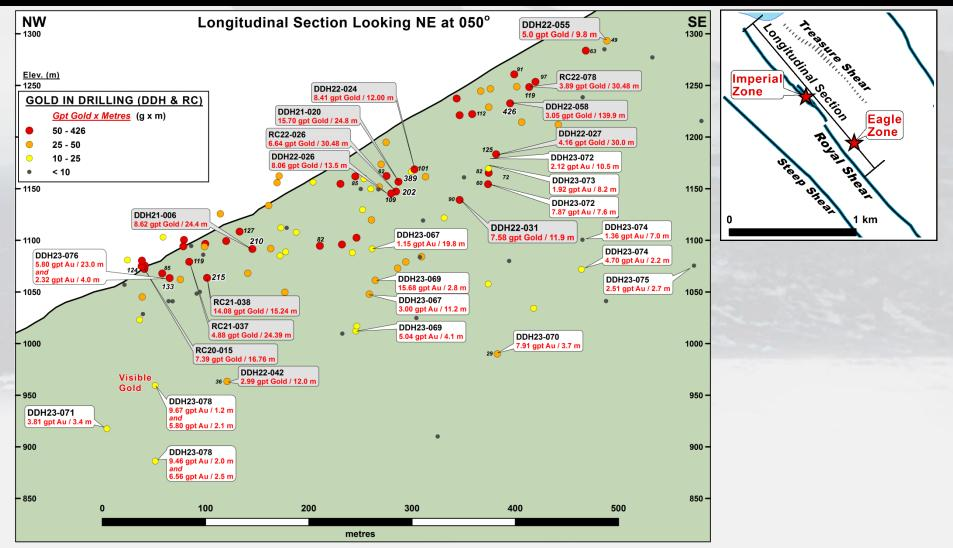


Reliance Gold Project Royal Shear Geology & Cross Sections



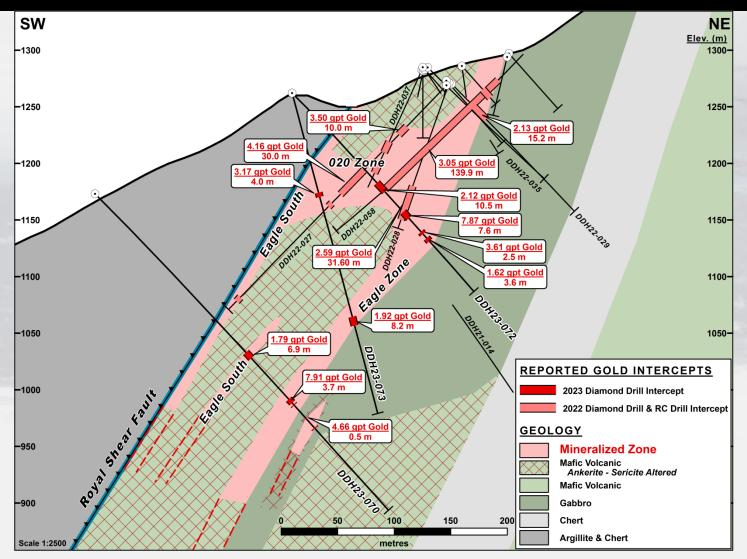
Reliance Gold Project Eagle Zone Longitudinal Section – 550 m Trend

ENDURANCE GOLD



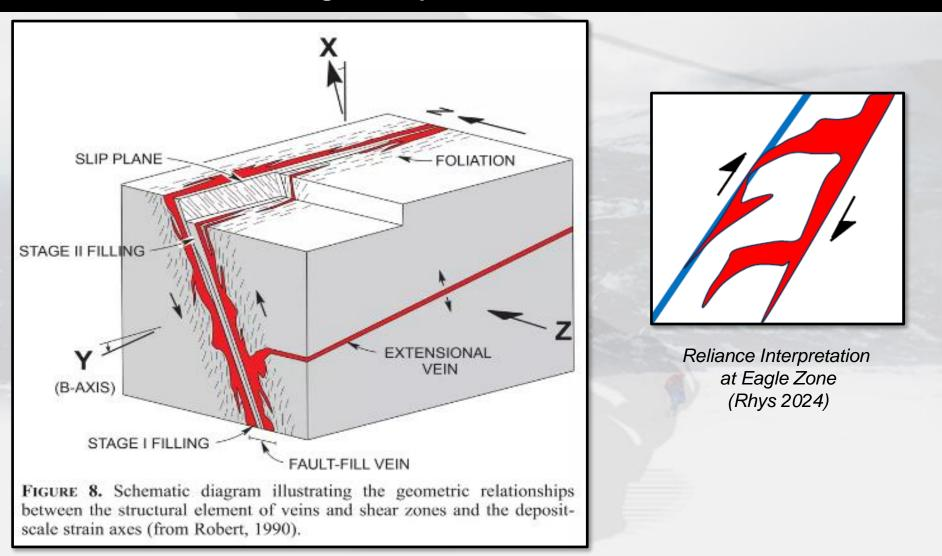


Reliance Gold Project Eagle Cross Section DDH23-070, -072, -073





Reliance Gold Project Eagle to Imperial Structural Model





Reliance Gold Project Eagle Mineralized Breccia Textures

Gold - Arsenopyrite Quartz Breccia (Cataclastite) 6.19 gpt Gold over 0.85 m



DDH22-027 @ 116.4m

on 027 Vein Margin

Gold - Aspy "Coxcomb" Quartz Breccia 14.35 gpt Au /2.0 m



DDH22-031 @ 128 m

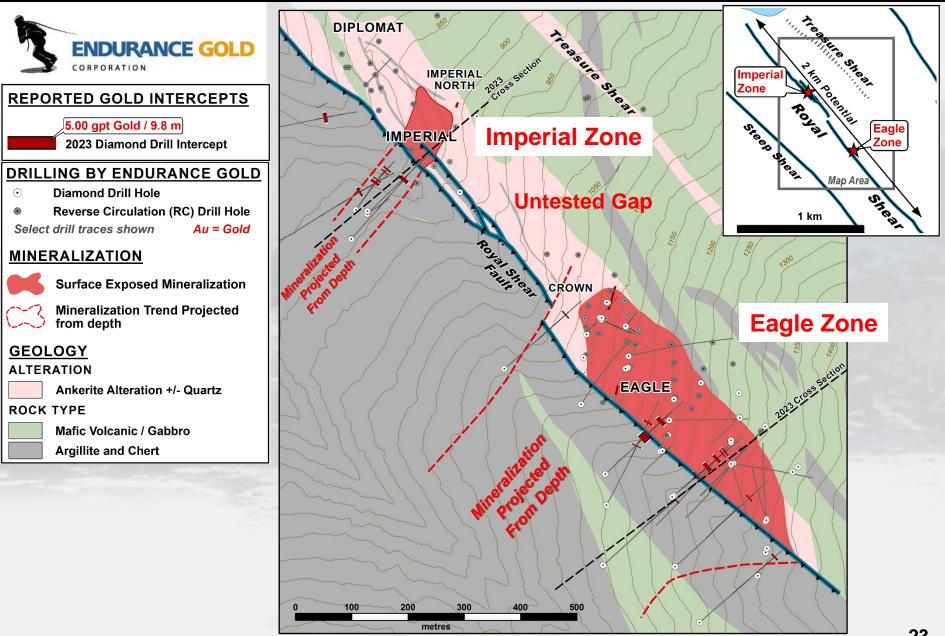


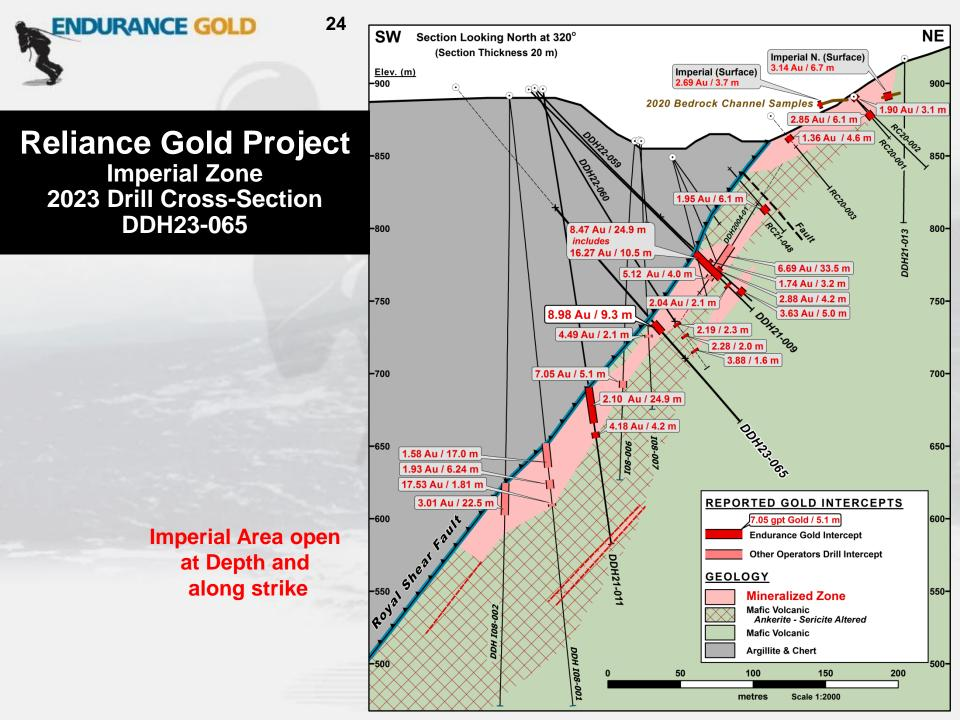
Reliance Gold Project Visible Gold in 2023 Drilling: DDH23-078

DDH23-078 Visible gold in "Coxcomb" Quartz Vein BX 9.67 gpt Gold / 1.2 m



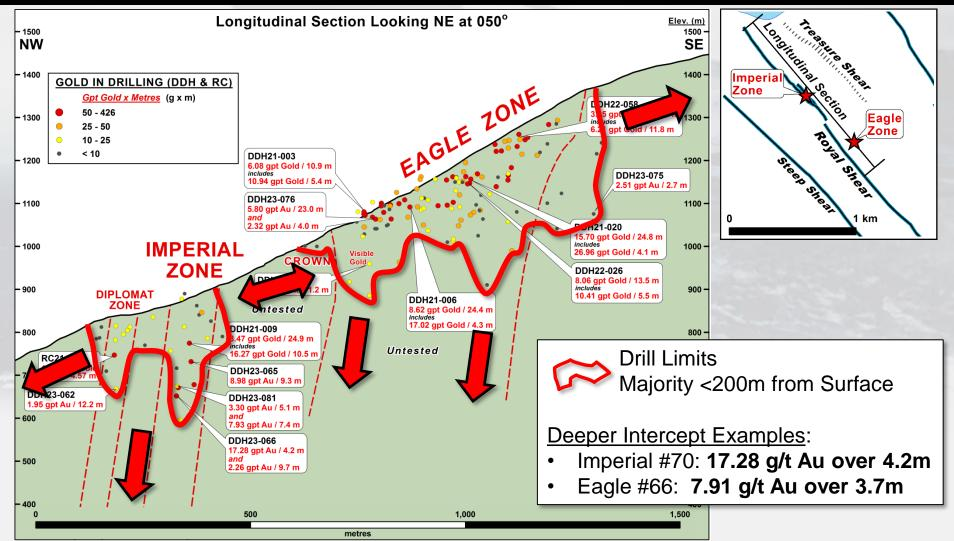
Reliance Gold Project Royal Shear Geology & Cross Sections





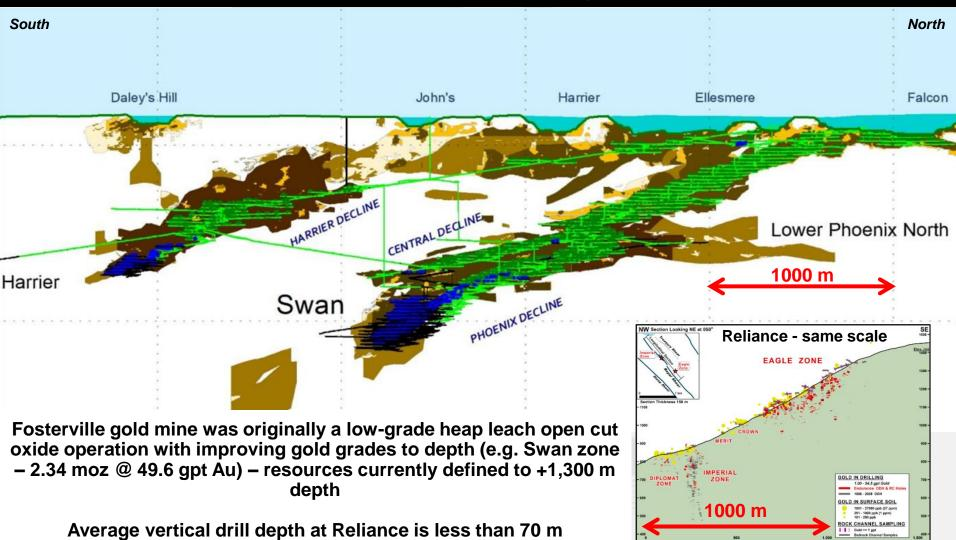


Reliance Gold Project Royal Shear Longitudinal Section

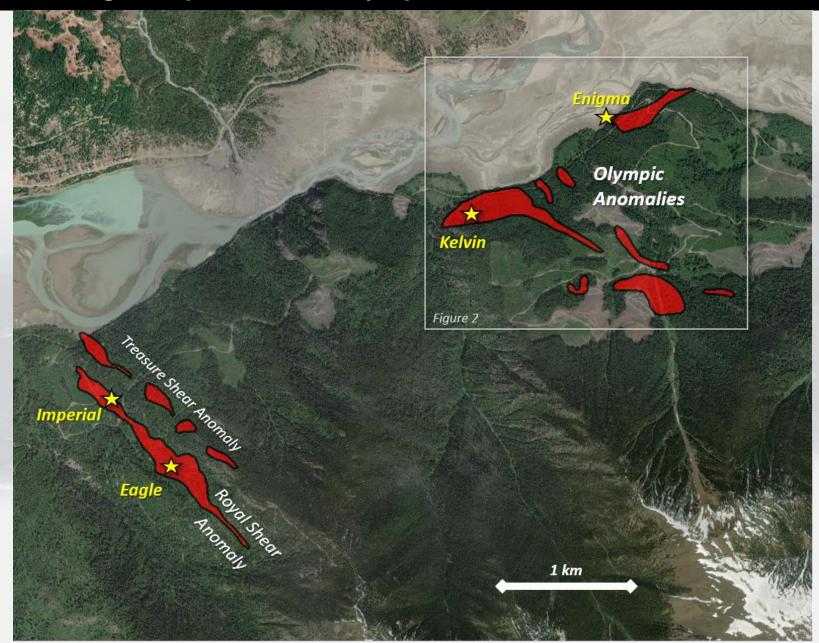




Reliance Gold Project Fosterville Analogy?



Reliance Gold Project, B.C. Eagle, Imperial & the Olympic Geochemical Anomalies





Reliance Gold Project, BC Conclusions

- An outstanding New Exploration Discovery in an historically productive multimillion ounce Orogenic Gold Camp.
- Wide pervasive iron-carbonate sericite alteration, sulphidization, breccia, and antimony indicate an "Epizonal" Orogenic setting in a "brittle" structural regime – Epizonal comparables to Fosterville, Australia and recent Newfoundland discoveries.
- Model provides potential for a major gold system with depth continuity.
- RC & DDH Drilling has delivered a high percentage of significant and excellent intersections.
- New discovery at the Eagle Zone is now 550 m X 150 m defined by over 70 RC and DDH – Average 5.17 gpt Gold over average intersection width of 9.6 m Open at depth and along strike.
- Wider 30 m wide shallow plunging mineralized trend confirmed at Imperial.
- New parallel mineralized trends developing as high priority drill targets



Reliance Gold Project, BC Planned 2024 Program

- Up to 10,000 m of diamond drilling on the fully-permitted Royal Shear trend
- Geological, structural, mineralogical and metallurgical studies at Eagle and Imperial
- Revise 3D geological model in anticipation of an inaugural mineral resource estimate at Eagle and Imperial
- Geochemical surface sampling to open up trends and parallel structures
 - Develop drill-ready targets at Upper Eagle, Enigma, Olympic soil grids
- Community consultation:
 - Drill permit application in the Olympic Area
- Continue environmental baseline studies

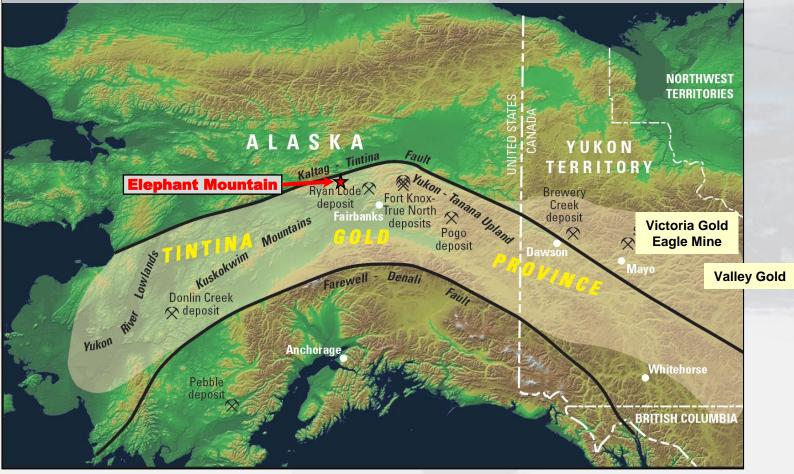


ALASKA GOLD PROJECT



Tombstone (Tintina) Gold Province - Alaska & Yukon

Alaska ranks in the Top 5 in Fraser Institute's Investment Attractive Index

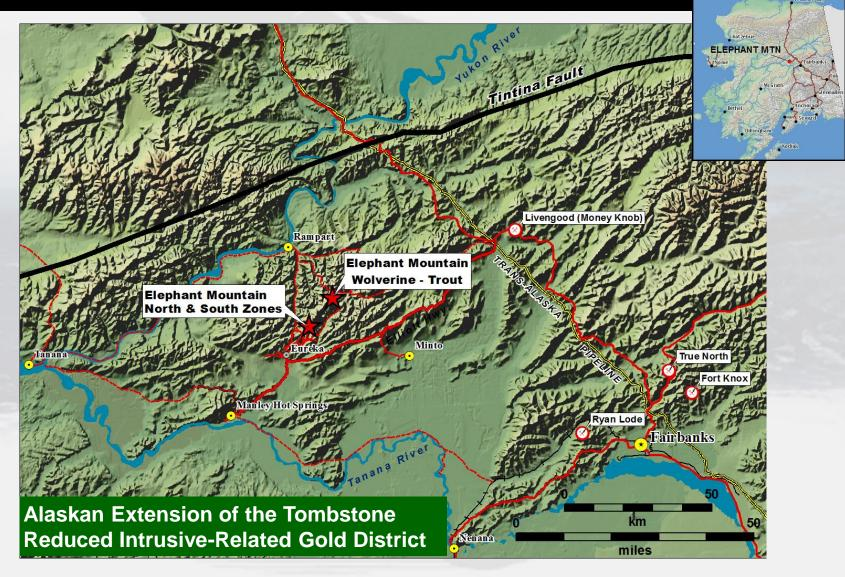


Map source: USGS Fact Sheet 2007-3061

ENDURANCE GOLD

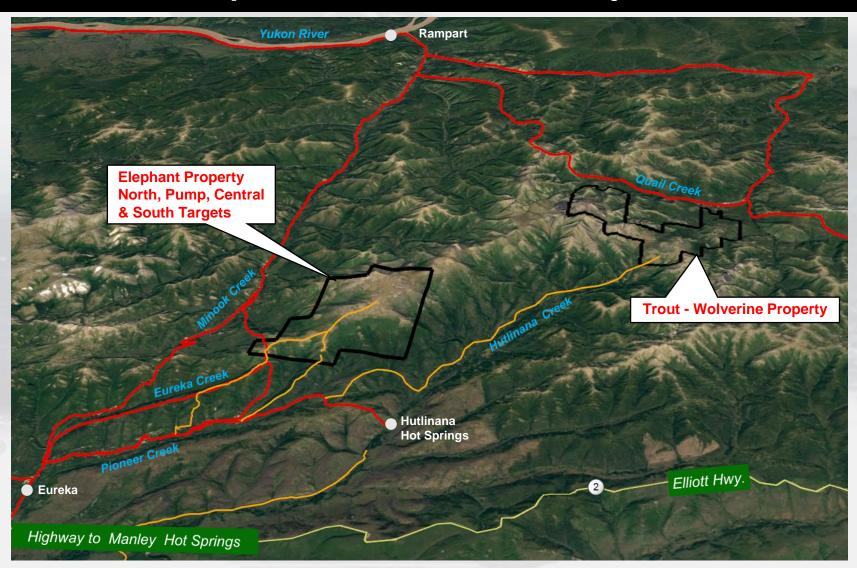


Alaska Properties – Road Accessible



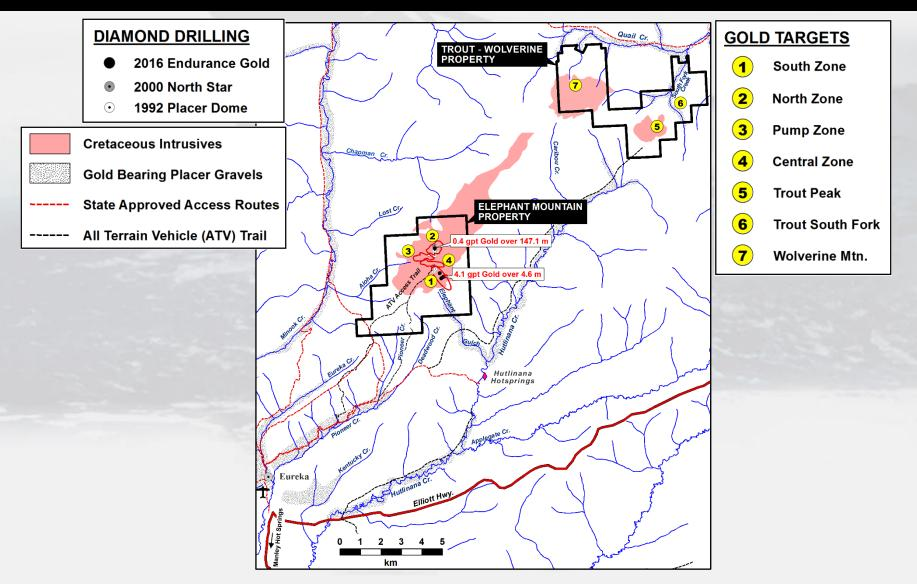


Elephant Mountain Gold Project





Elephant Mountain Gold Project



Elephant Mountain Gold Project, Alaska

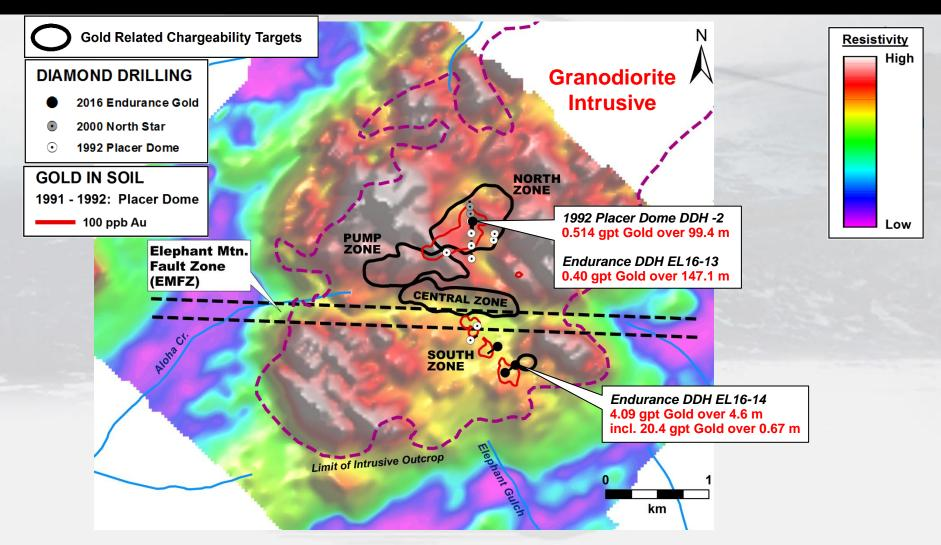
- Own 100% of Elephant Claims Option to Earn 100% on Trout Claims
- Road and State trail accessible in Central Alaska. Permitted for Drilling
- State Mining Claims Central Alaska

ENDURANCE GOLD

- Target Similarity to Fort Knox AK, Golden Summit AK, Snowline, Eagle (Yukon)
- Six intrusive hosted gold target areas within a 12 x 5 km district All zones are open to expansion through geochemical exploration
- Drilling to date indicates a large 2 x 2 km gold mineralizing system straddling a wide intrusive-hosted fault zone with 4 targets, 2 targets with wide low-grade gold and narrower high grade gold
- South Zone Discovery step out drilling a high priority
- North Zone, Pump Zone & Central Zone chargeability targets warrant grid-drilling to discover higher grade feeder structures.
- Trout Peak Target a high priority for drilling
- Trout South Fork target warrants drilling

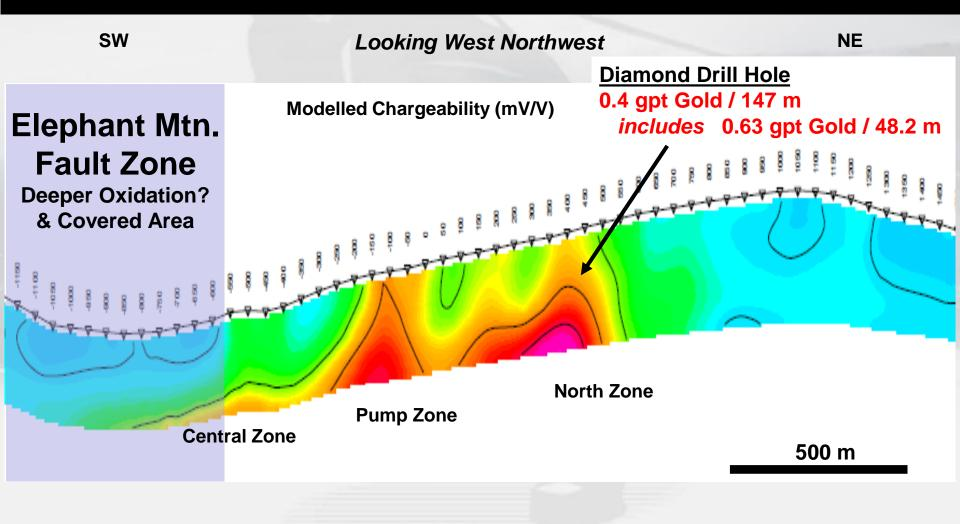


Elephant Mountain Gold Project Airborne Geophysics – 7200 Hz. Resistivity



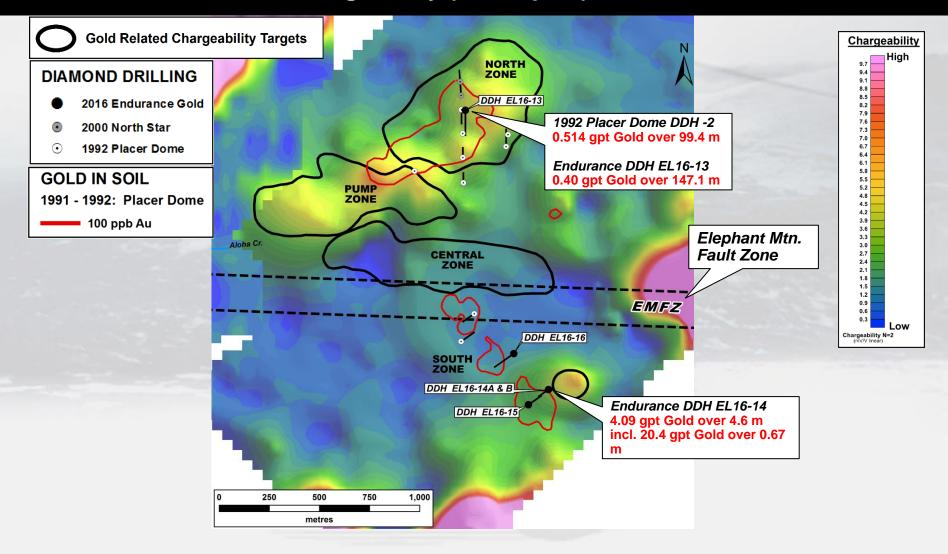


Elephant Mountain Gold Project Intrusive Hosted - Induced Polarization Anomalies



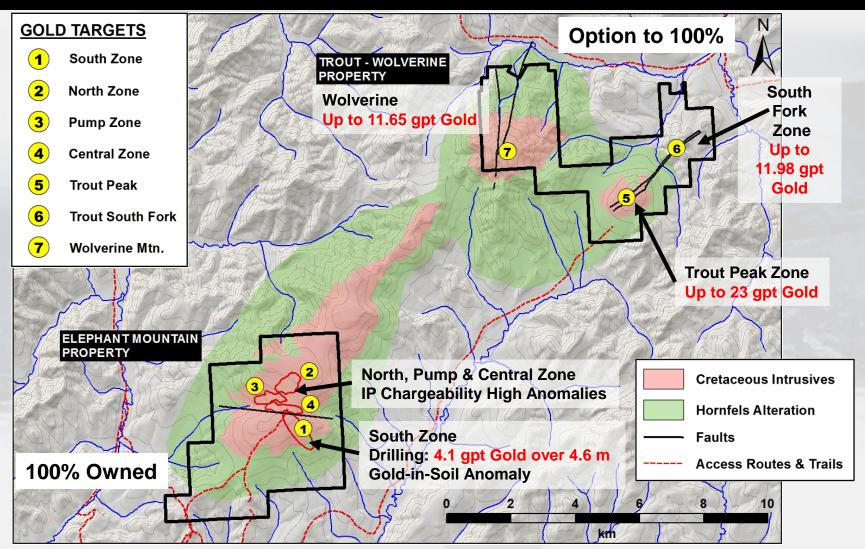


Elephant Mountain Gold Project Chargeability (50m dipole) – N2





Elephant Mountain Gold Project – Area Geology





Elephant Mountain Gold Project Eureka – Manley Hot Springs District, Alaska

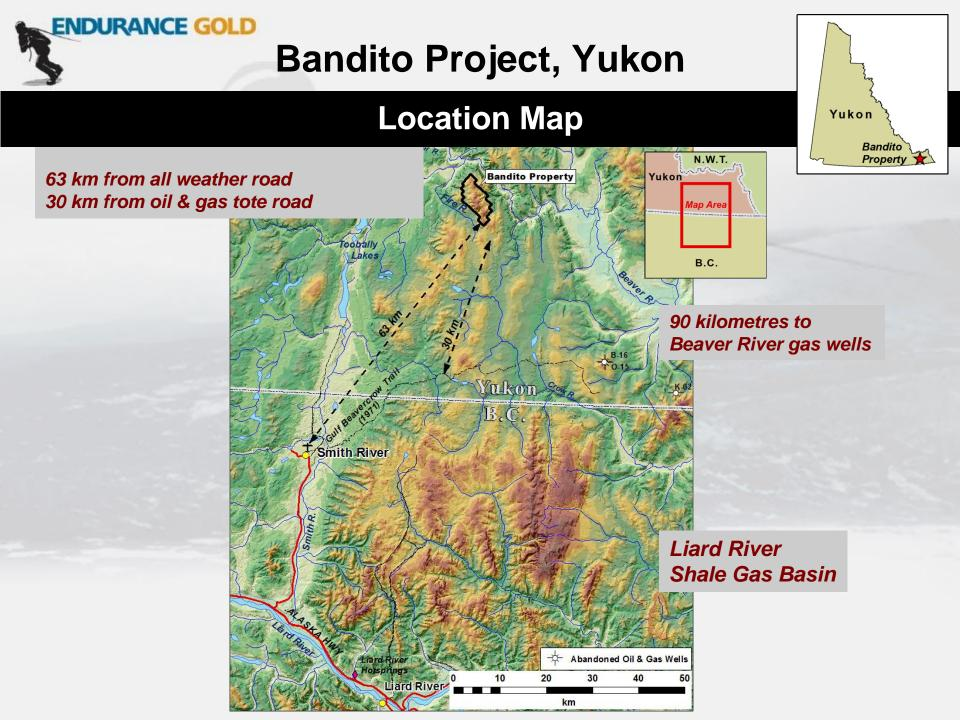
- 1. Elephant Property 100% owned
- 2. Trout Wolverine Property Option to own 100%
 Remaining obligation US\$60,000 cash by Dec 2024

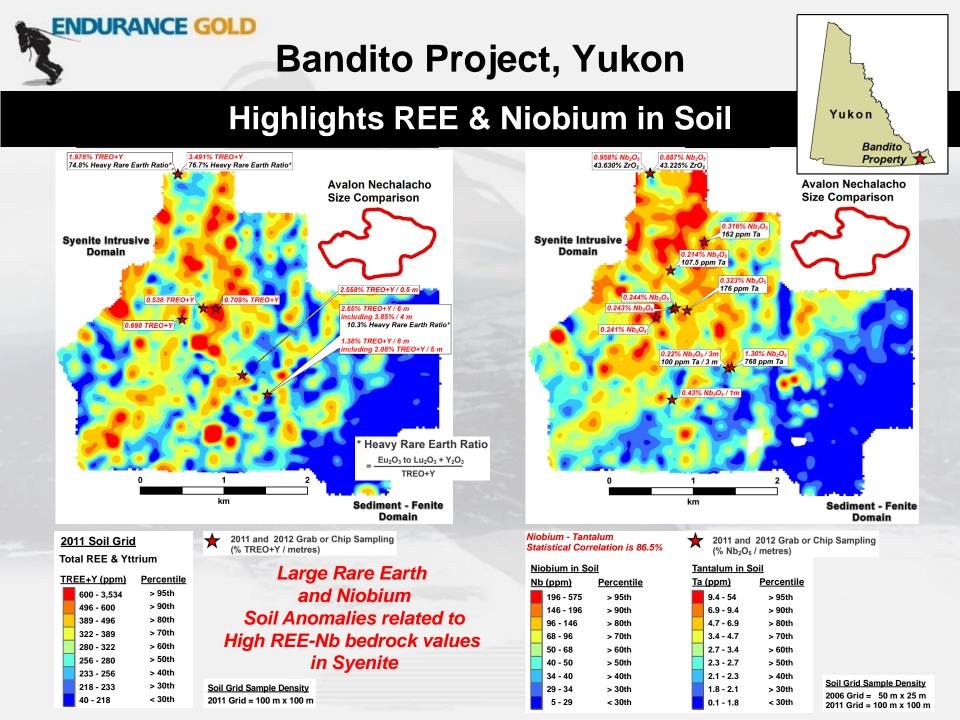
Both Properties subject to 1% NSR after buyout

BANDITO REE-Nb PROJECT Yukon

ENDURANCE GOLD

100% Endurance Owned Rare Earth-Niobium-(Nickel-Copper) Target







Bandito Project, Yukon

Sodium and Potassium Metasomatism

Yukon Bandito Property

Albite – potassium feldspar Fenite or fenitized intrusive dykes



Grabs up to 6.8% TREO

Multistage fluorite hematite monazite plagioclase Fenite



Bandito Project, Yukon

Project Highlights

Yukon

Bandite Propen

- Drill Ready REE target 3.0 by 0.5 Km Rare Earth System in Fenite 2.3% TREO+Y over 6 m with 10.8% Heavy Rare Earths in Fenite - plus consistently high niobium values in Fenite.
- 2. Drill Ready Nb-Ta targets Over 30 chip & grab samples contain in excess 0.143% Nb₂O₅ with values up to 1.3% Nb₂O₅ and 0.094%Ta₂O₅ in syenite.
- Up to 1.8 km by 600 m TREE+Y and Niobium-Tantalum soil anomalies in +4 square km altered "Red Syenite" together with values up to 3.49% TREO+Y with 76% Heavy Rare Earth and 0.96% Nb₂O₅ indicate discovery potential for volumetrically large Syenite-Intrusive hosted REE-niobium-tantalum deposits. Drill Ready after intensive prospecting and trenching.
- 4. The alteration and "pregnant" rare metals system remains open to expansion within the current property.
- 5. The Copper-Nickel "Discovery" soil anomaly is 1000 by 600 m, much larger that the area of known mineralization (580 by 200 metres). **Drilling warranted.**



Bandito Project, Yukon

Next Steps

- Yukon Bandito Property
- 1. LiDAR Completed in 2022 assist with defining lithological contacts, intrusive contacts
- 2. Airborne + Ground Geophysics To define system size with radiometrics.
- 3. Additional soil & rock sampling To define limits of the large intrusive-hosted rare earth, niobium, and tantalum system.
- 4. Yukon Class 1 Permit approved for 2023 2024 Renewal in Progress this permit allows some recon drilling
- 5. Class 3 Drill and Trench permit application under consideration.
- 6. Drilling Several rare earth, niobium/tantalum and nickel-copper targets warrant drill testing.
- 7. Trenching To identify controls and extent of rare earth and niobiumtantalum mineralization in intrusive-hosted and fenite targets.

CORPORATION

www.endurancegold.com

Robert T. Boyd, P.Geo. is a qualified person as defined in National Instrument 43-101 and supervised the compilation of the information forming the basis for this summary. Any historic data summarized in this presentation should not be relied upon.

Suite 1212 – 666 Burrrard Street Vancouver, BC V6C 2X9 Canada Toll Free Phone: 877-624-2237

EDG: TSX.V | ENGF: OTC Pink | Frankfurt: 3EG